



















	Site Boundary		Employment		Existing Pedestrian Links
	Existing / Proposed Trees		Residential		Proposed Pedestrian Links
	Existing Hedges		Local Centre		Potential to Improve Pedestrian Connectivity
	Existing Ponds		Primary Schools		Gateway Features
	Water Course		Balancing Ponds		Improved Transport Corridor
	Site Access		Green Infrastructure		Play Areas
	Permitted Schemes		Flood Storage Area		Common Land